

Platform Features



IN SAFETY Site

Are you managing:

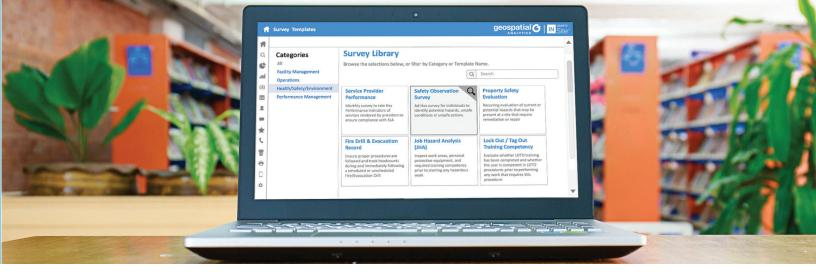
- Safety inspections with paper forms?
- Safety data with spreadsheets?
- Program metrics from multiple sources?

Real estate facility managers are increasingly focused on maintaining an effective safety management program. The ability to maintain a comprehensive set of information is essential for the success of an employee health and safety (EHS) program. Assessment of facility and asset condition via on-site inspections and checklists helps asset owners understanding safety needs, potential risks, compliance and management of an effective EHS management program.

Creating a comprehensive repository of safety information serves many purposes, including the storage of safety documents, such as standards, plans and training materials. This information can create visibility to potential risks, facilitate collaboration and employee engagement, as well as document a full audit trail. In addition, having this information can facilitate reporting on areas of safety that are improving or declining over time.

With such complexity and risks, it is essential to have a software platform that is robust and flexible to be able to adapt to ever changing business conditions and industry requirements. Geospatial Analytics Safety InSite[™] provides such an environment, with all of the features needed to enable a successful program.





Survey Library

Utilize templates directly from the Survey Library, modify the survey templates, or create your own surveys. All surveys incorporate a powerful set of features including geo-tagging, date stamping, skip logic, links to content and databasing of results. A robust set of best in class templates, include:

- Safety compliance surveys
- Safety observations

Equipment inspections

- Safety audit surveys
- Job hazard analysis

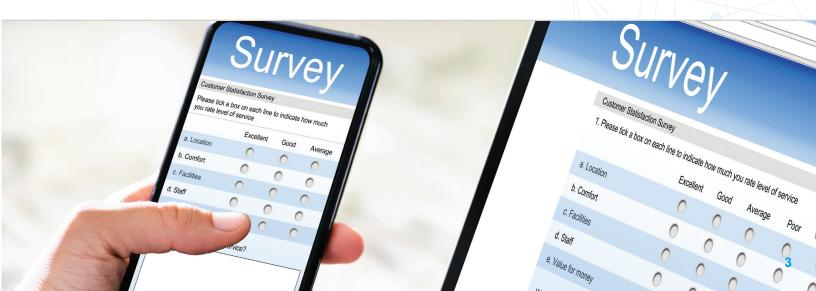
Facility inspections

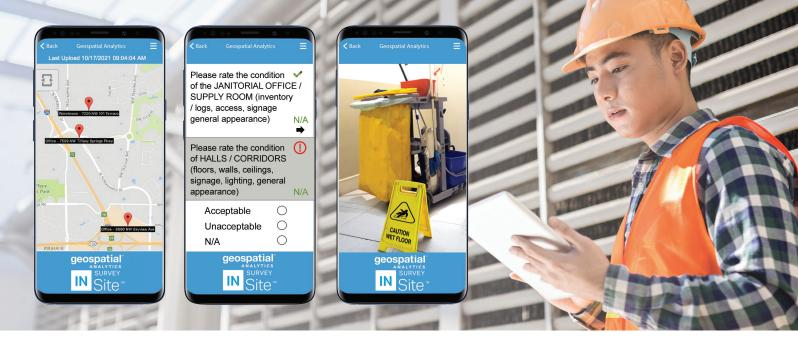
Document Library

Store documents within any record within any module, such as site plans, equipment schematics, user manuals, photos and emails.

- Maintain safety standards
- Document safety programs
- Access vendor SLAs

- Provide training materials
- Access emergency action plans
- View safety programs





Mobile App

Download Geospatial Analytics Survey InSite[™] and immediately empower your workforce with a mobile app in which surveys can be conducted from mobile devices.

- Safety observations
 S
 - Safety incidents

• Job hazard analysis

Survey Scheduler

Leverage powerful system features to manage when surveys should be conducted, and when they are due. Users can create ad hoc surveys as needed.

- Schedule start dates and complete dates
- Manage planned and active schedules
- Easily create 100s or 1,000s of surveys
- Monitor program status

Data Loader

Quickly create new content or modify existing content by uploading spreadsheet data into the system. Existing property, asset, contact and other data in your spreadsheets can be incorporated into the module records with a few simple steps.

- Property spreadsheets
- Vendor spreadsheets
- Equipment spreadsheets



Modular Design

Using the modules, you can view data sets such as your entire portfolio of properties or assets. This enables you to quickly view assets at a given property, the condition of the assets and related projects or plans.

- Property records
- Asset records
- Space records
- Vehicle records
- Vendor records

	Property	Redmond, WA Office	Redmond, WA Office	Interior Inspection	
	Se Floor	Building Exterior	Se Floor 01	Floor Inspection	
	ER Space	NW Parking Lot	EF Office 01	Space Inspection	
	😂 Floor	Floor 01	Flooring	Element Condition	
•	E Space	Office 01	E [#] Walls	Element Condition	
	E Space	Office 02		Element Condition	
	Se Floor	Floor 02		Element Condition	
	E Space	Cubical 01	Lighting	Element Condition	
	E Space	Cubical 01	Doors	Element Condition	
	ER Space	Conference Room 01	Undows	Element Condition	

Dashboards

Dashboards provide comprehensive views of your data, allowing you to access trends, monitor progress, risks and KPIs. Dashboards are personalized so that individual users can see the information that is specific to their needs.

- Program reporting
- Employee engagement
- Safety incidents
- KPIs and metrics
- Vendor performance

Resource Library


You can utilize the Resource Center to organize, store and distribute documents, including:

- Training materials
- Equipment manuals
- User guides

No Code Capabilities

Use the Admin Console to configure the user interface to meet your business needs, including:

- Configure surveys
- Configure records
- Configure reports





		-	-	and a	-	1		-6
ff co	onference Room 1877:	1 > Phoenix, AZ Office Building		Q Search	geo	spatial O	IN Site	
ft	Summary R	elated Records Surveys	Document	s Dashboa	ards Calculators		A	
2	Space Type Assessmen	nt						and the second second
	Space Type Asse	ssment Calculator			Save	Cancel		
h	Element	Condition Rating Por	tíolio Mean	Delta	Space Type An			
5	Ceilings	Good (4)	3.5	0.5	Total Score	23.0		
	Walls	Fair (3)	2.8	0.8	Portfolio Average	21.5		
8	Floors	Fair (3)	3.2		Delta	6.4%		
2	Doors	Good (4)	4.5	0.5	Space Type Rank	467 of 1892		1000
-	Furniture	Good (4)	3.5	0.5	Decile	3rd		
	AV Equipment	Good (4)	4.0	0.0	Space Type Varian			
*	Calculate TOTAL	23	21.5	15	Portfolio Variance	.453		1
e				-				

Analytic Calculators®

Leverage powerful analytics to improve decisions and add value.

Review safety trends
 Identify and assess risks
 Prioritize alternatives

Web-Based Surveys

Configure and distribute easy-to-use web-based surveys for occasional users of the platform, such as employees, service providers and other stakeholders. This capability can significantly leverage your safety programs by facilitating:

- Employee safety surveys
- Employee feedback
- Assessments

- Service provider data collection
- Stakeholders and partners
- Safety observations

Reporting

The comprehensive capability of the structured and ad hoc reporting allows you to quickly access and structure all of your data for reporting to meet any type of requirement.

- Pre-configured reports
- User-defined reports
- Spreadsheet-based reports



Access & Security

The system provides unmatched ability to configure user access, view and edit capabilities.

- Roll-based
 Location-based
- Comprehensive access for management

Integration Capabilities

The system provides a robust set of APIs to integrate with legacy systems.

Financial systems
 CMMS

Geographic information systems

Value

Geospatial Analytics Safety InSite[™] costs a fraction of most safety software programs. The intuitive interface allows for easy implementation and ongoing support, furthering reducing your Total Cost of Ownership while increasing engagement by employees and contractors.

- Increase productivity and engagement
- Improve employee well-being

Mitigate risks and reduce claims

Increase EHS compliance

FEATURES	Safety InSite	Product A	Product B	Product C	Product D
MOBILE APP FORMS	0				
WORKFLOW MANAGEMENT	Ø				
SAFETY MANAGEMENT	0				
INTERACTIVE DASHBOARDS	Ø				
SYSTEM INTEGRATION	Ø			\bullet	\bigcirc
DYNAMIC DATABASE	Ø		C	\bigcirc	\bigcirc
NO CODE ENVIRONMENT	Ø		\bigcirc	\bigcirc	\bigcirc
ANALYTIC CALCULATORS	Ø	\bigcirc	\bigcirc	\bigcirc	\bigcirc
KEY	Excellent	Very Good	Good	Fair	O Poor

Headquarters 11201 N Tatum Blvd, Suite 300 Phoenix, AZ 85208

Geospatial Analytics InSite Platform[™] provides a comprehensive set of strategic technologies to reduce cost, decrease risk and improve asset performance.

T

ff

Geospatial Analytics[®] software provides a no code environment which allows it to quickly adapt to the unique needs of any real estate organization. Contact or visit us at:

877.291.3282 info@geospatialanalytics.com www.geospatialanalytics.com





Visualize Analyze Optimize®